MINISTRY OF PUBLIC WORKS Hydraulic Research Division (HRD)

M.A.Amatali M.Sc. Head Hydraulic Research Division

ORGANIZATIONS WATER SECTOR IN SURINAME

- MINISTRY OF NATURAL RESOURCES
- MINISTRY OF PUBLIC WORKS
- MINISTRY OF AGRICULTURE
- MINISTRY OF SPATIAL PLANNING
- MINISTRY OF PUBLIC HEALTH
- MINISTRY OF REGIONAL DEVELOPMENT
- MINISTRY OF TRANSPORTATION
- MINISTRY OF EDUCATION
- MINISTRY OF LABOUR, TECHNOLOGY AND ENVIRONMENT
- INSTITUTES, NGO'S AND PRIVATE SECTOR

MINISTRY OF PUBLIC WORKS

- MAIN INFRASTRUCTURE
- URBAN PLANNING
 - SERVICE FOR URBAN PLANNING
- URBAN DRANAGE
 - URBAN DRAINAGE DIVISION
- COASTAL AND RIVERBANK PROTECTION
 - COASTAL AND RIVERBANK PROTECTION DIVISION
- ENVIRONMENTAL HYDRAULICS AND HYDROLOGY
 - HYDRAULIC RESEARCH DIVISION
- METEOROLOGY
 - METEOROLOGICAL SERVICE SURINAME

HYDRAULIC RESEARCH DIVISION

- Establishment
 - 9 november 1962
- Purpose of the service
 - Promote the optimum utilization, management and protection of the water resources
 - Promote adequate water control

HYDRAULIC RESEARCH DIVISION

Duties/working area

- Collect, process and publish data on hydrology, hydraulics and water quality
- Establish, develop and maintain a national data bank on water
- Execute measurements and research in the field of hydrology
- Execute measurements and research in environmental hydraulics

HYDRAULIC RESEARCH DIVISION

Duties/working area

- Execute measurements and research in the field of water quality
- Contribute to research in the field of environment
- Water resources agency
- Functioning as focal point for water related areas
- Provide advice in the field of water and the environment

Field of activities

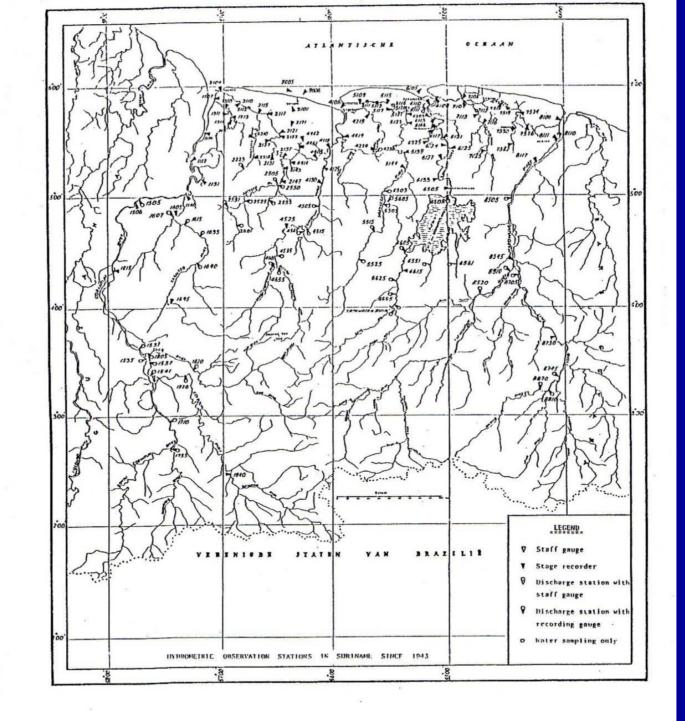
- 1. Basic hydrometric, hydraulic and water quality data collection
- 2. Project base activities
 - Hydrology
 - Hydraulics en morphology
 - Water quality and Environment

3. Provide Advice

- To Ministry of Public Works
- To the government regarding water and environment

4. Provide external services

- Supplying existing information, data and reports
- Executing field measurements
- Analyzing water samples on chemical water quality and plankton



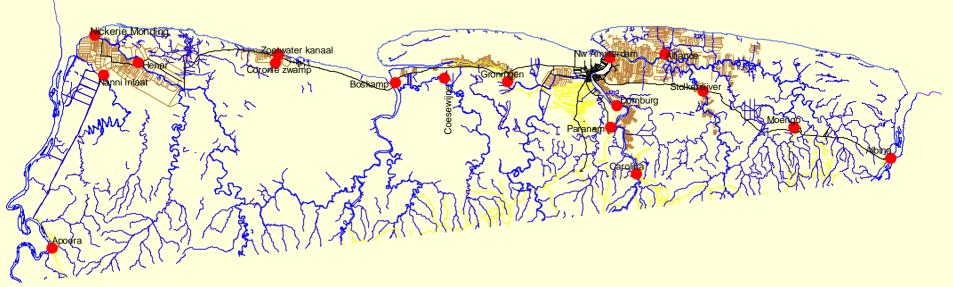
National base observation stations since 1943

- Drainage area Corantijn river
 24 observational stations
- Drainage area Nickerie river
 - 18 observational stations
- Drainage area Coronie
 - 1 observational station
- Coppename river
 - -10 observational station

National base observation stations since 1943

- Drainage area Saramacca
 - 18 observational stations
- Drainage area Suriname river
 21 observational stations
- Drainage area Commewijne/Cottica river
 - 10 observational stations
- Drainage area Marowijne river
 11 observational station

Current Operational Base Hydrometric stations HRD



Publication Base data

Hydrological Annuals

 Annual publication of the data of all the base stations of the national observational network


Hydrological Data

- Secondary processing data of all the data of the each catchments from the establishment of the first station
- Statistical analyses















PAST EXECUTED ACTIVITIES

- Water resources studies
- Irrigation and salt intrusion
- Water use and management
- Navigability of the Suriname river
- Water quality en environmental studies
- Studies and measurement regarding erosion and sedimentation
- Counterpart in water related studies executed by consultants

ON GOING PROJECTS AND ACTIVITIES

- Hydrological study urban drainage
 - Sommelsdijkse kreek
 - Saramacca canal
- Coastal erosion/protection and ICZM
 - Coronie coast
 - Paramaribo/Wanica/Commewijne
- Irrigation
- Water Quality and environment
 - Intensify the existing network
- Participation in establishment of EFWS
- Upgrading of HRD
 - Modernization of observation methods
 - Modernization of the databank
 - Upgrading personnel

EXISTING DATA AND INFORMATION

Technical Archive

- Data and information on water
- Hydrological Annuals, Hydrological Data's and other publications
- Maps and drawings
- Data on water level, stream flow, discharge and other hydrological parameters
- Data on erosion and sedimentation

EXISTING DATA AND INFORMATION

Technical Archive

- Cross-sections of the coast, rivers and other water courses
- Data on water currents and float measurements
- Data on water quality
- Registration charts and raw data
- Data on ground level and bench marks
- Aerial photographs

EXISTING DATA AND INFORMATION

Library

- Reports and publications of HRD
- Reports and publications of other relevant agencies
- Literature regarding water

Policy Info and Data Sharing

- Request for the Government of Suriname
 <u>– Director</u> of Ministry of Public Works
- External services
 - Based on existing official pricelist
- Library
 - Stakeholders may visit the library and have access to existing books and reports
 - Stakeholders may borrow books and reports from the library only with permission of Head HRD

THANK YOU